

The tract herein to be conveyed is also subject to sewer easement extending from the property of the

Trustees of the General Electric Pension Trust to the Hocking River. Said sewer presently crosses the

Southwest corner of the tract herein to be conveyed, from a point in the West line approximately 115 feet

The tract herein to be conveyed is intended to be all of the lands of James G. Hope and Lydia B. Hope

On the West by the lands of the Trustees of the General Electric Pension Trust of the City of New York,

The tract herein to be conveyed contains 32.281 acres, more or less, exclusive of the Baltimore and Ohio

Railroad Right of Way. 1.078 acres is reserved for a highway easement, and approximately 2.0 acres is

1. 7.94 acres conveyed to State of Ohio by instrument recorded in Volume 315, Pages 801 through 806,

from the river bank to a point approximately 10 feet East of the West line at the river bank.

Surveyed by Elmer S. Barrett, Registered Surveyor No. 2890, on October 7, 1965.

which are bounded as follows:

part of a 179.73 acre tract conveyed to James G. Hope by Sidney L. Parker, et al., as recorded in Athens and an extension of the East line of said land to the center of the Hocking River.

On the North by the centerline of U.S. Route 50.

On the South by the center of the Hocking River.

occupied by the Hocking River and its North bank.

On the East by the lands of Jessie A. and Carrie Roberts.

and containing 1.30 acres, more or less.

County Deed Records, Volume 159, Page 341.

And being more particularly described as follows:

That part of the following described tract that lies North and West of the Northern right of way line of U.S.

Situated in Canaan Township, Athens County, Ohio, and being part of Fractional Section 34, Township 5

North, Range 13 West, of the Ohio River Survey. Also being a part of a 77.66 acre tract conveyed to J.G.

Beginning at a nail in bottle cap in the centerline of U.S. Route 50, said point also being in the East line of

iron pin in the South right of way line of the Baltimore and Ohio Railroad; thence continuing with said East

1077.19 feet, said iron pin being approximately 8 feet from the river bank; thence with the meanders of the

Hocking River the following courses and distances South 89° 43' 23" West, 463.32 feet, South 63° 11' 47"

thence with a new line through the above mentioned 179.73 acre tract, said line being an extension of the

East line of a tract now owned by Trustees of the General Electric Pension Trust of the City of New York and the State of New York, North 2° 28' 30" East, 635.57 feet, passing an iron pin at 68 feet on the top of the river bank, to an iron pipe, said iron pipe being the Southeast corner of the Trustees of the General Electric Pension Trust; thence continuing North 2° 28' 30" East with the East line of said Trust, 775.04 feet, to an iron pipe in the South right of way line of the Baltimore and Ohio Railroad; thence continuing North 2° 28' 30" East, 165.38 feet to a Parker-Kallon nail in the centerline of U.S. Route 50; thence South 89° 57'

East, 1100.40 feet to the place of beginning, and containing 35.386 acres, more or less.

the above mentioned 77.66 acre tract; thence with said East line South 2° 57' 10" West, 166.07 feet to an

line South 2° 57' 10" West, 1157.19 feet to a point in the center of the Hocking River, passing an iron pin at

Also excepting the following:

West, 430.55 feet and South 77° 34' 30" West, 258.74 feet to a point in the center of the Hocking River; Athens County Deed Records.

Hope by Eva G. Welsh as recorded in Athens County Deed Records, Volume 155, Page 384. Also being a

Route 50 as constituted on the date hereof, and being 14.8 acres, more or less.

2. South 00°11'16" East a distance of 100.00 feet to an existing iron pin;

4. South 02°09'54" West a distance of 774.69 feet to an existing iron pipe being a point on the northerly

Thence leaving said westerly boundary and along said limited access/right of way line South 89°50'58" West

Thence leaving said limited access/right of way line and along said East boundary line the following seven

Thence leaving said East boundary and along said centerline North 89°50'07" East a distance of 658.35 feet

to the principal point of beginning containing 15.1893 acres more or less subject to all legal easements and

a 5/8" iron pin set on the East boundary of a tract transferred to East State Street Development Company

Situate in the Township of Canaan, now City of Athens, Athens County, Ohio:

passing through an existing iron pipe at a distance of 608.95 feet and going a total distance of 663.22 feet to

limited access/right of way line of U.S. Route 50 and being a point on the South property line of the grantor;

3. South 89°48'44" West a distance of 4.11 feet to a 5/8" iron pin set;

LLC as recorded in Official Records Volume 408 at Page 1550;

1. North 02°30'01" West a distance of 55.45 feet to an existing iron pin;

2, North 51°20'01" West a distance of 93.25 feet to an existing iron pin;

3. North 08°38'59" East a distance of 143.95 feet to an existing iron pin;

4. North 09°39'59" East a distance of 261.47 feet to an existing iron pin;

5. North 03°48'01" West a distance of 260.36 feet to an existing iron pin;

6. North 31°33'17" East a distance of 117.44 feet to an existing iron pin;

rights of way.

7. North 05°04'21" East a distance of 66.36 feet to a point in the centerline of East State Street;

ш

Athens County Records. Affects the surveyed parcel as shown.

Company as disclosed by the document recorded August 29, 1991 in/as Volume 102, Page 80 of

-SEE SHEET 5-

SHEET INDEX FOR TOPOGRAPHIC INFORMATION

To Menard, Inc. and First American Title Insurance Company:

This is to certify that this map or plat and the survey on which it is based were made in accordance with the 2016 Minimum Standard Detail Requirements for ALTA/NSPS Land Title Surveys, jointly established and adopted by ALTA and NSPS, and includes Items 1-5, 6(a), 7(a)(b1), 8, 9, 11, 13, 14, 16-19 and 20(\$1,000,000) of Table A thereof. The fieldwork was completed on September 15, 2016.

Easement from Jesse Roberts to The State of Ohio recorded September 9, 1955 in/as Volume 167,

Page 346 of Athens County Records. The easement does not touch the surveyed parcel.

Transportation Company Railroad right of way North 89 Degrees 48 Minutes 44 Seconds East, 1470.00 Date: 11/02/2016

thence, South 78 Degrees 08 Minutes 30 Seconds West, 258.74 feet to a point in the West-line of

aforementioned tract; thence, along said line, North 02 Degrees 15 Minutes 27 Seconds East, 336.3 feet to

Beginning at an iron pin set in the South right of way line of the C.S.X. Transportation railroad right of way.

said pin being 25 feet right of railroad center-line station 8577+60 and being 143.3 feet South and 2314.08

feet West of the North-east corner of Fraction 34; thence along the South right of way line, South 89

Degrees 48 minutes 44 Seconds West, 1470.00 feet to an iron pin set at 25 feet right of railroad center-line

station 8562+90; thence North 00 Degrees 11 Minutes 16 Seconds West, 100.00 feet to an iron pin set at

75 feet left of railroad center-line station 8562.90; thence along the North right of way line of the C.S.X

feet to an iron pin set at 75 feet left of railroad center-line station 8577+60; thence South 00 Degrees 11

Minutes 16 Seconds East, 100.00 feet to the point of beginning and containing 3.375 acres (147,000 sq ft)

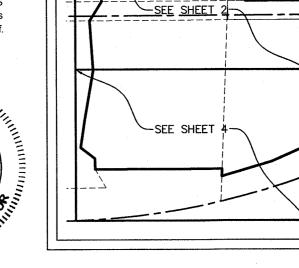
of which 0.85 acres are in Canaan Township and 2.525 acres are in Athens City Corporation.

Situated in Fraction 34, T.5 North, Range 13 West, Canaan Township, Athens County, Ohio, and

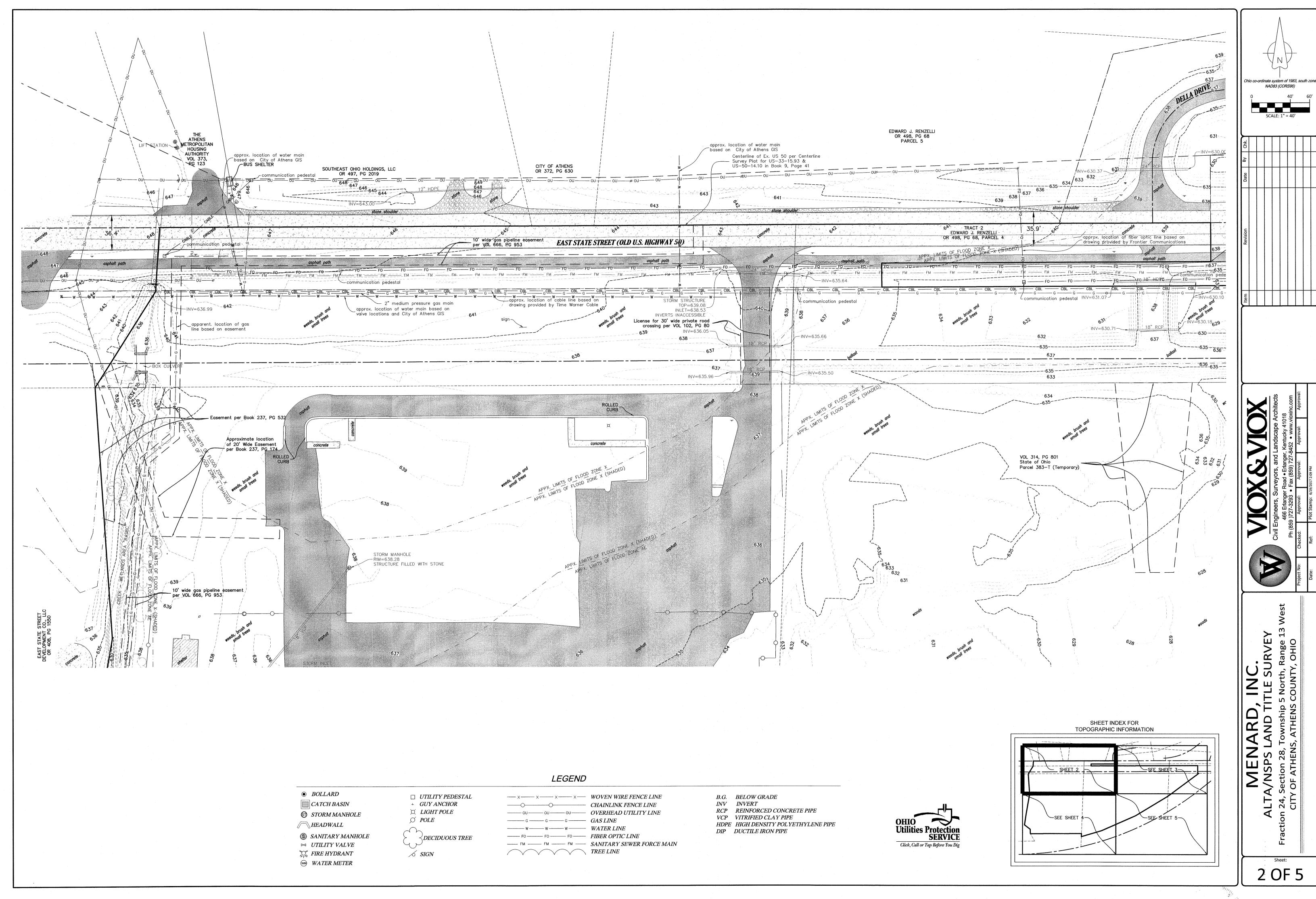
being part of C.S.X. Transportation railroad right of way and being more particularly described as

the point of beginning and containing 8.66 acres.

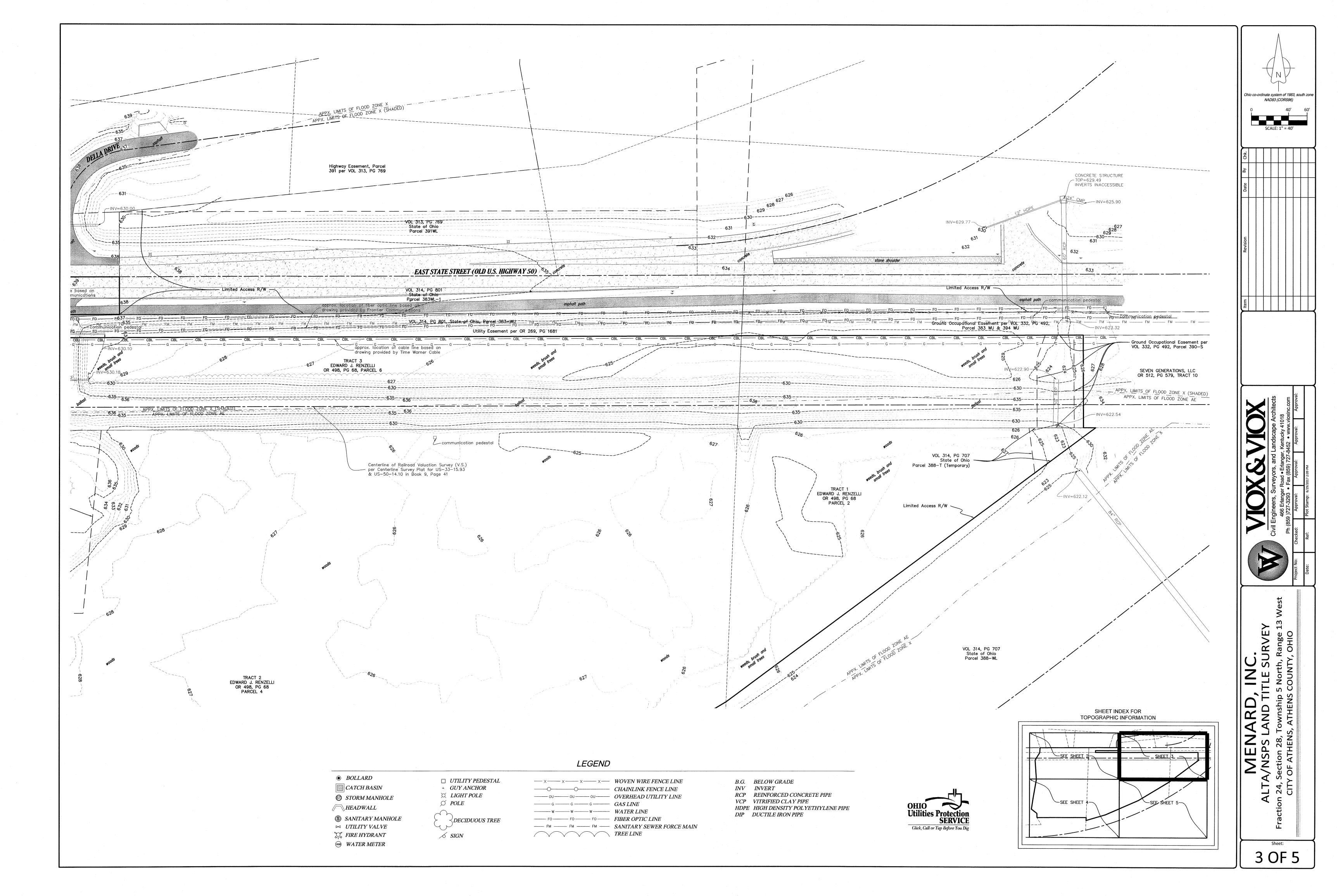
**JOSHUA** DAVID WERNER 8619 Professional Surveyor No. 8619

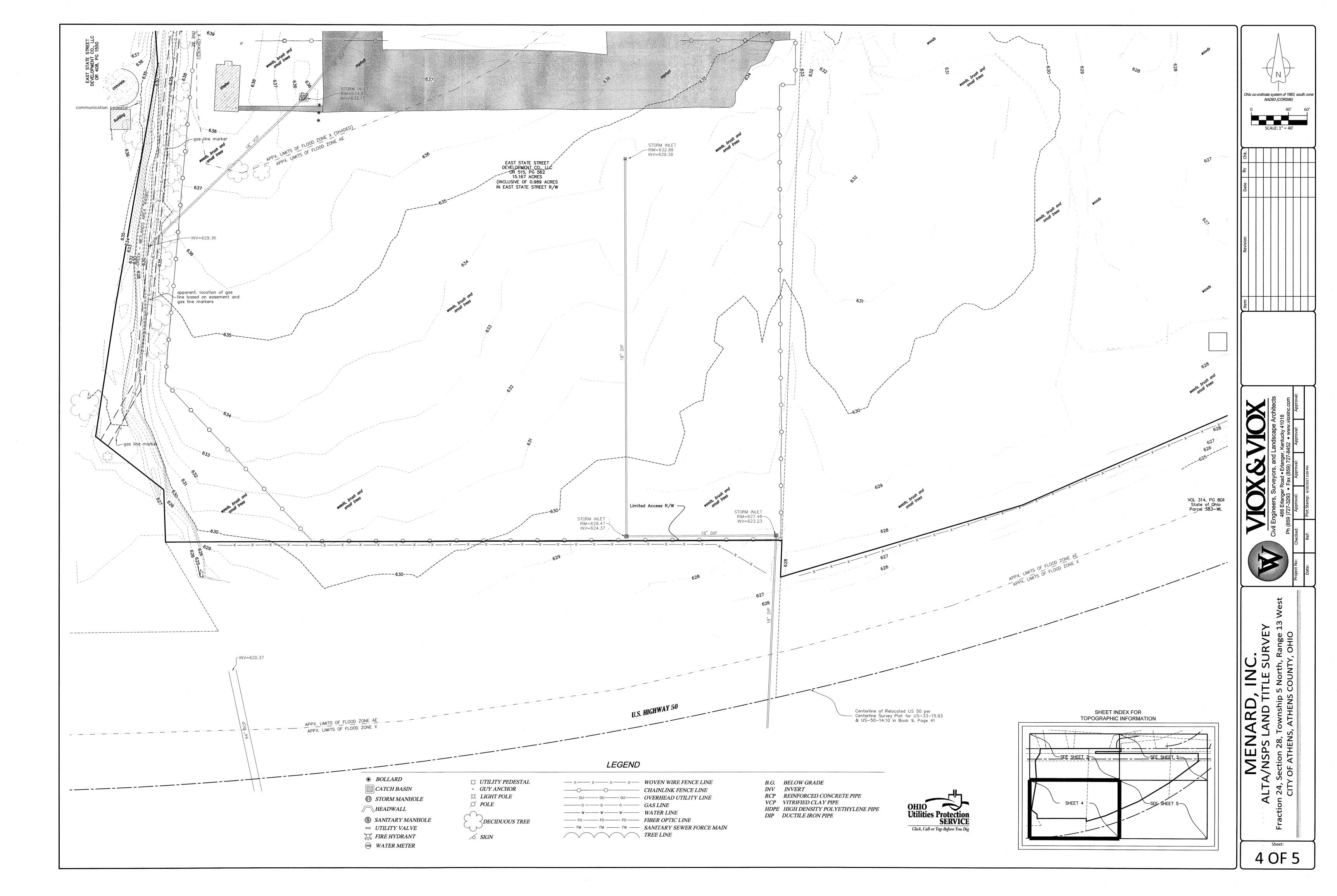


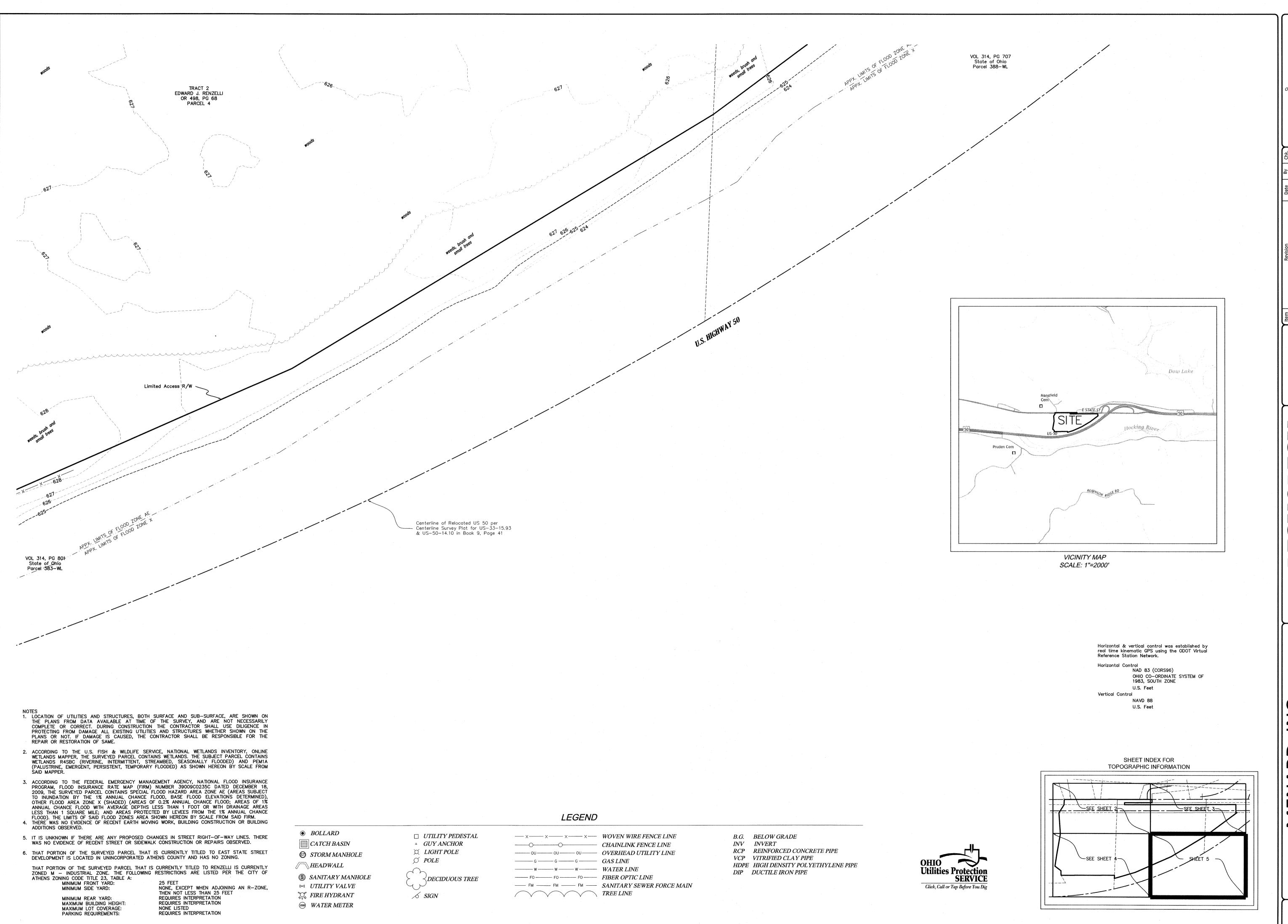
Z



2 OF 5







M

5 OF 5